Systematic versus Systemic

April Renard, P.E. LADOTD Highway Safety



What is systematic?

Methodical in procedure or plan
Marked by thoroughness and regularity

Tends to be reactive



What is systemic?

- Common to a system, affecting the body generally
- Most commonly used in medical field
- Tends to be proactive



Example 1 - Medical





Example 1 - Medical





Example 1 - Medical

- Systematic: Prescribing medicine at the time of diagnosis of diabetes
- Systemic: Identifying the risk factors that contribute to diabetes (BMI, insulin sensitivity) and applying appropriate countermeasures (modified diet and exercise)



Example 2 - Roadway Departure





Example 2 - Roadway Departure





Example 2 - Roadway Departure

- Systematic: Rank 2-lane rural roads by % of ROR crashes
- Systemic: Rank 2-lane rural roads by presence of risk-factors associated with ROR crashes
 - Degree of horizontal curvature
 - Lane width
 - Shoulder width
 - Density of curves
 - Speed differential between tangent segments and curves



Example 3 - Intersection

- Systematic: Rank urban intersections by crash rate
- Systemic: Rank urban intersections by presence of risk factors
 - Intersection control
 - Left or right turn lanes
 - Left-turn signal phasing
 - RTOR
 - Photo enforcement
 - Speed



More Info

• http://safety.fhwa.dot.gov/systemic/

U.S. Department of Transportation Federal Highway Administration

Office of Safety A Systemic Approach to Safety - Using Risk to Drive Action



Louisiana's Experience

Intersection Safety Action Plan
Low-Cost Safety Improvements at Curves and Intersections

Current Approach



Intersection Safety Action Plan

Process	Category	Number of Intersecti ons	Construction Cost (\$ Million)	Enforcement, Education and EMS Costs (Annual \$ Thousand)	Estimated Annual Fatalities Reduced
Systematic	Intersection sign/marking improvements - state	941	2.82		8.57
Systematic	Intersection sign/marking improvements - local	73	0.23	and the second se	0.19
Systematic	Signal improvements - state intersections	460	13.87		4.62
Systematic	Signal improvements - local intersections	64	1.92		0.88
Systematic	Detection control systems	70	3.5	No. of Concession, Name	1.00
Systematic	Pedestrian improvements	55	1.1	A DESCRIPTION OF THE OWNER OF THE	0.20
Systematic	Lighting	188	9.4		3.00
Systematic	Pavement friction improvements	106	5.3		1.80
Systematic	Red Light Running Enforcement Enhancements	820	0.3		2.10
Comprehensive	3E Corridors	8 corridors	4.0	.8	6.40
Comprehensive	3E Cities	4 cities	4.0	.8	3.40
Comprehensive	3E Parish	3 parishes	3.0	.6	2.30
Comprehensive	3E New Orleans	1 city	3.0	.6	2.10
Traditional	Roundabouts and left turn lanes	13	10.4		1.82
Total			62.84	2.8	38.38

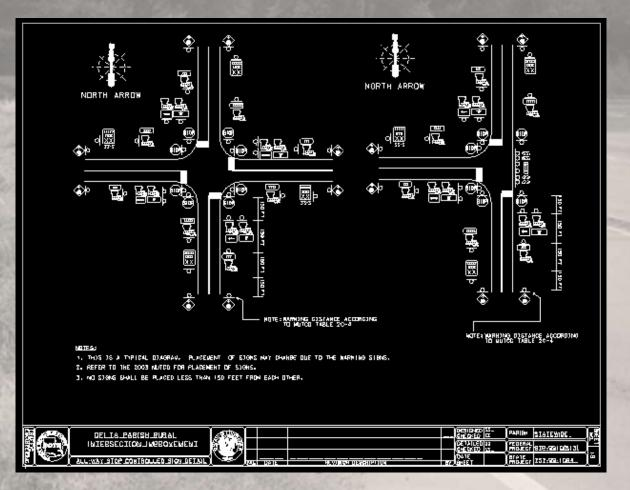


Intersection Safety Action Plan

Category	Threshold Crash Level (Five Years)	Number of Statewide Crash Intersections	Number of Targeted Five- Year Crashes in the Intersections	Fatalities per 100 crashes	Annual Targeted Crash Reductio n(2)	Annual Estimated Fatality Reduction
Enhanced Sign and Marking – Stop Rural State Intersections	5 crashes	579	5,372	1.87	260	4.86
Enhanced Sign and Marking –Stop Urban State Intersections	20 crashes	450	14,931	0.43	716	3.07
Enhanced Sign and Marking – Unknown Rural State Intersections	5 crashes	104	858	1.03	41	0.42
Enhanced Sign and Marking – Unknown Urban State Intersections	20 crashes	48	1,774	0.26	85	0.22
Total	Net Man	1181			1102	8.57
(1) Assumes 80% of locations can be imp (2) A CRF of .3 is used	proved				-	

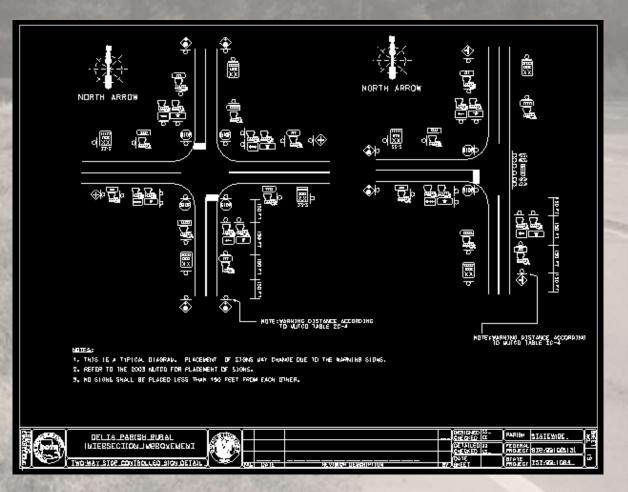


AWSC 2-lane



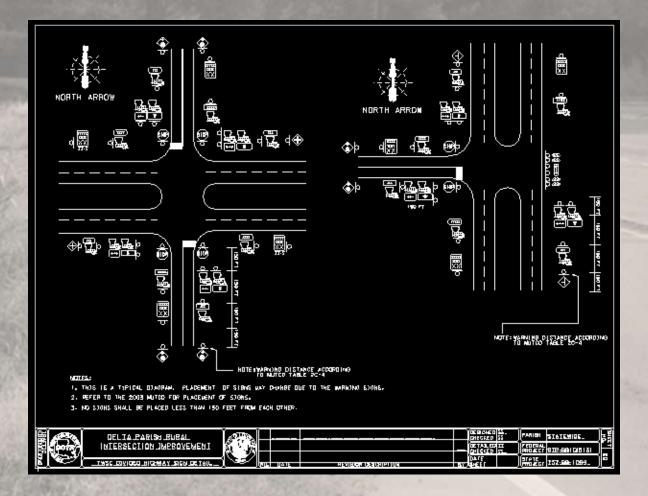


TWSC 2-lane



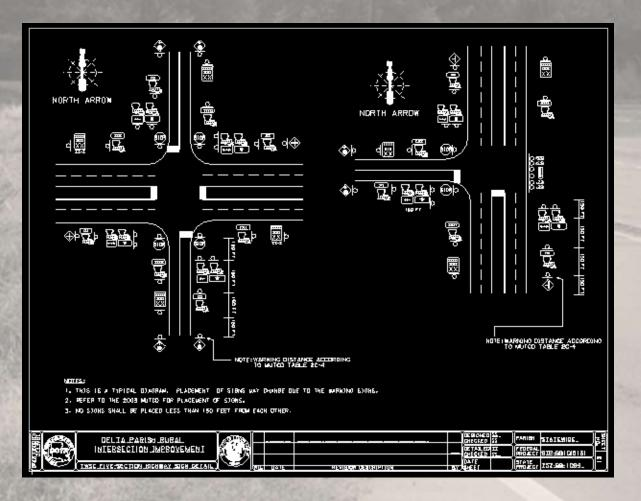


TWSC 4-lane divided



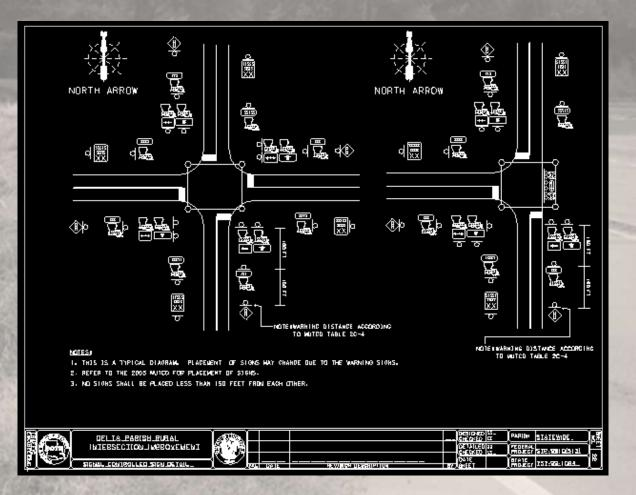


TWSC 5-lane





Signalized 2-lane





Intersection Safety Action Plan

Implemented at 205 intersections
Evaluation being conducted by MRI Global



Lessons Learned

- We can quantify the expected reduction in crashes!
- Typical plan sheets do not provide enough specific information
- Signs not always doubled up
- Signs not always replaced with larger sign
- Exceptions not documented



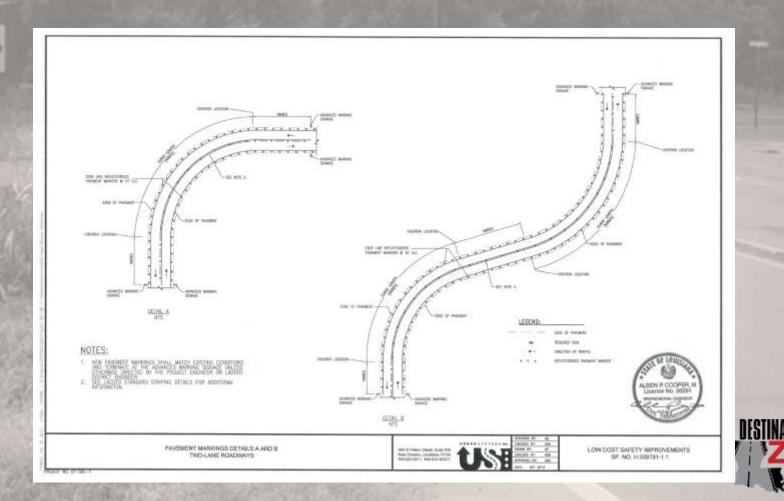
 Curve locations selected based on: • Minimum number of crashes = 5 50% Roadway Departure Intersection included if within the same roadway segment (min. 5 crashes per year) Site specific plan sheet for each location: 969 curves • 114 intersections

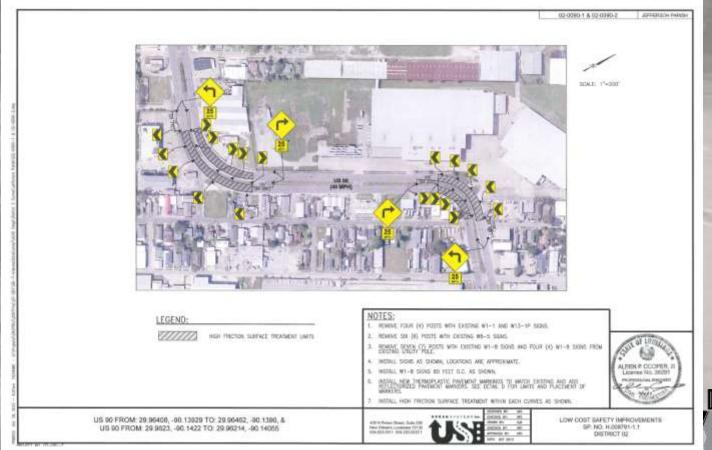


- 6" Edge lines (CMF = 0.825)
- Chevron & Curve Warning signs (CMF = 0.592)
- High Friction Surface Treatment (CMF = 0.76)
- Advance street name











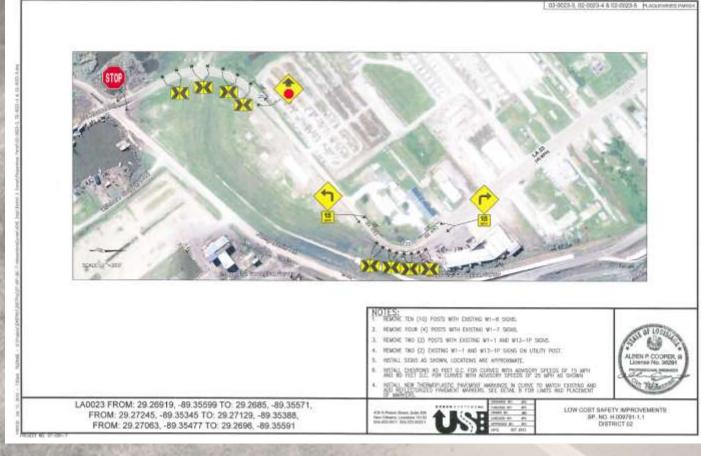


" SOLE GATE DOP THE AT APPRECIACE ON MAY SHE

LOW COST SAFETY IMPROVEMENTS

SP. NO. H.006791-11 DISTRICT 02







- H.009791 District 61
- H.011233 District 02
- H.011234 District 62
- September letting
- LaSET for evaluation



Lessons Learned

manne

MALLAN CALLER



Current Approach

 SHSP Infrastructure and Operations Emphasis Area Action Plan – Strategy 2

 Program, design and construct safety improvements on state highways and local roadways through a systemic (risk-based) safety analysis for roadway departure and intersections.



Current Approach

Strategy 2

- Action Step 2.1 Identify the roadway safety risk factors.
- Action Step 2.2 Identify locations for systemic safety improvements.
- Action Step 2.3 Identify appropriate countermeasures, develop an implementation process and prioritize locations.
- Action Step 2.4 Implement appropriate countermeasures
- Action Step 2.5 Track and evaluate safety performance



AS 2.1 & AS 2.2

Systemic Safety Project Selection Tool

Find out more about the

the highest or most reliable rating.

Star Quality Ratings for CMFs

Read more about the star quality rating applied to CMFs in the Clearinghouse. The star rating is based on a scale (1 to 5), where a 5 indicates

C ESDepathment of hangestration Federal Highway Administration



CMF

.

Search CMEs

Search for:

Countermeasure Name

in.

(hig is man simplif) (the flug) being () get up for our a holositeter () have

About CMFs | Submit CMFs | Resources | Contact



afety Program



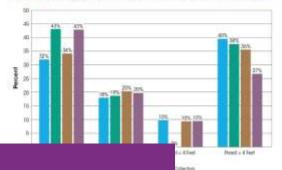
http://setuty.then.del.gov

ministension constantiations with documented earch advections will be systematically implemented at the signed overon. Chevroic and Large Assew signs, larger signs, restrike staps, basine defauition, and entersion knew.

hoad (365)

I Dames (ITV)

Figure 1. Thurston County Analysis of Shoulder Type and Width for Risk Factor Selection.



South Carolina Case Study: Systematic Intersection Improvements

I shoulder genoter than 4 hort while only 37 percent of all re-resent for hand 4 level accounted for more than 30 percent of anxees arather in accessive diapercent (38 percent to 37 percent = 11 percent), any

defacable approach to identifying entress for improvement prior in a enternal. Upon conditions of the systemic analysis, Theorem Cook along using the seconds or documentation for the respect. The WSDOT meeting the systemic recommensation identified through the systemic and applementation by a local appeary with limited fanding and staffing means softly pleasing process in that the expensions generaled Cooky dety Planning (2020) astronice.

Sele Roads for a Seler Pattern



Camparys Sciences

on a star of South a

AM ROOM

rederal Highway Administration

Target Classification

Highway Class	Tot Acc	Fatal Acc	Injury Acc	PDO Acc	Num Fatalities	Num Injured
	2020	1	605	1414	1	914
A-Rural 2-lane cnt trn	23	0	8	15	0	20
B-Urban 2-lane cnt trn	1104	1	321	782	1	504
C-Rural 4-lane cnt trn	346	4	118	224	4	214
D-Urban 4-lane cnt trn	16806	39	4500	12267	41	7187
E-Rural 6-lane	5	0	0	5	0	0
F-Urban 6-lane	8365	6	1980	6379	6	3082
G-Rural 6-lane I-state	916	10	257	649	12	404
H-Urban 6-lane I-state	13183	52	3839	9292	56	6557
I-Urban other freewy	7699	5	2163	5531	5	3578
S-Service/Frontage	555	5	165	385	6	262
X-Exit/Ramp	861	0	216	645	0	324
1-Rural 2-lane	27418	531	11126	15761	593	17310
2-Rural 4-lane	552	11	179	362	15	325
3-Rural 4-lane div	3393	46	1312	2035	49	2216
4-Rural 4-lane I-state	7012	88	2271	4653	106	4021
5-Urban 2-lane	39234	218	12414	26602	239	20061
6-Urban 4-lane	16249	33	4363	11853	37	7166
7-Urban 4-lane div	27642	77	7635	19930	82	12393
8-Urban 4-lane I-state	14424	111	4018	10295	131	6617
Total	187807	1238	57490	129079	1384	93155



Target Crash Type

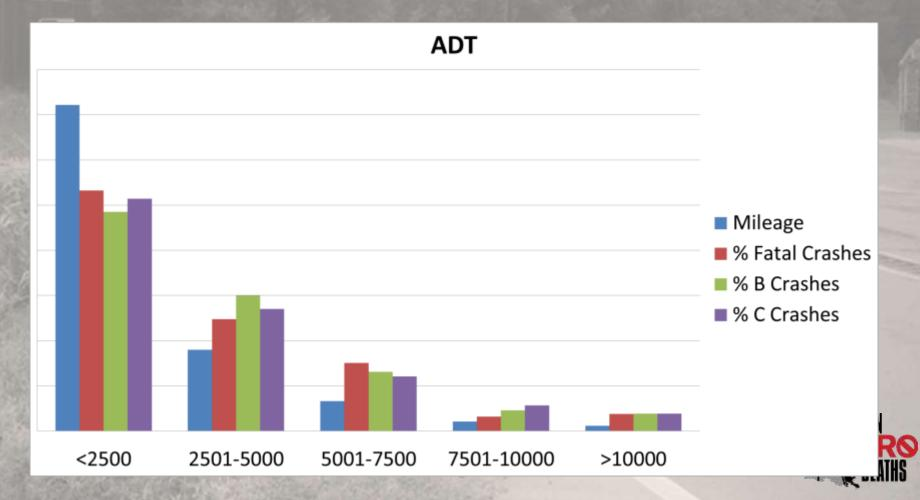
Type of Collision	Tot Acc	Fatal Acc	Injury Acc	PDO Acc	Num Fatalities	Num Injured
	12	0	3	9	0	4
Non Coll	16628	353	6868	9407	372	9085
Rear End	4406	20	1805	2581	20	3414
Head on	549	100	341	108	127	997
Rt Angle	1078	21	486	571	31	944
Left Turn-e	745	1	283	461	1	520
Left Turn-f	462	5	246	211	6	508
Left Turn-g	183	1	52	130	1	88
Right Turn-h	90	0	22	68	0	48
Right Turn-i	55	0	9	46	0	14
S Swipe(sd)	869	4	209	656	4	317
S Swipe(od)	1096	13	407	676	17	772
Other	2	0	0	2	0	0
Other	1243	13	395	835	14	599
Total	27418	531	11126	15761	593	17310

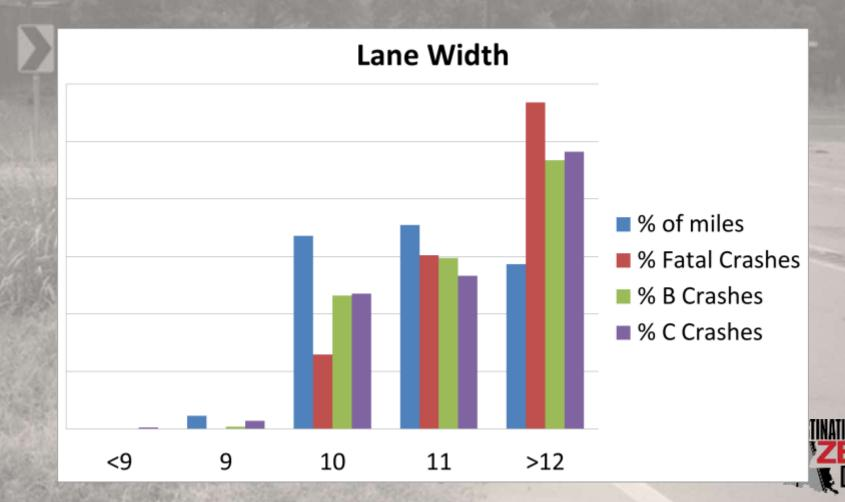


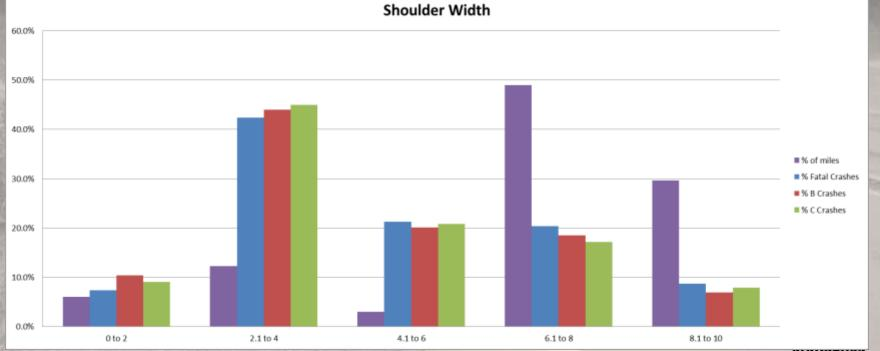
Target Crash Type

Type of Accident	Tot Acc	Fatal Acc	Injury Acc	PDO Acc	Num Fatalities	Num Injured
Run off rd	12117	316	5897	5904	331	7807
Overturn on rd	140	2	90	48	2	102
Coll wt ped	102	22	75	5	22	82
Coll wt veh	610	2	217	391	3	297
Coll wt pk car	5	0	3	2	0	3
Coll wt train	6	4	1	1	6	4
Coll wt bicycle	3	0	2	1	0	3
Coll wt animal	2301	2	228	2071	3	311
Coll wt fix obj	575	2	185	388	2	232
Coll wt other obj	301	1	58	242	1	88
Non Col on Rd	468	2	112	354	2	156
Total	16628	353	6868	9407	372	9085

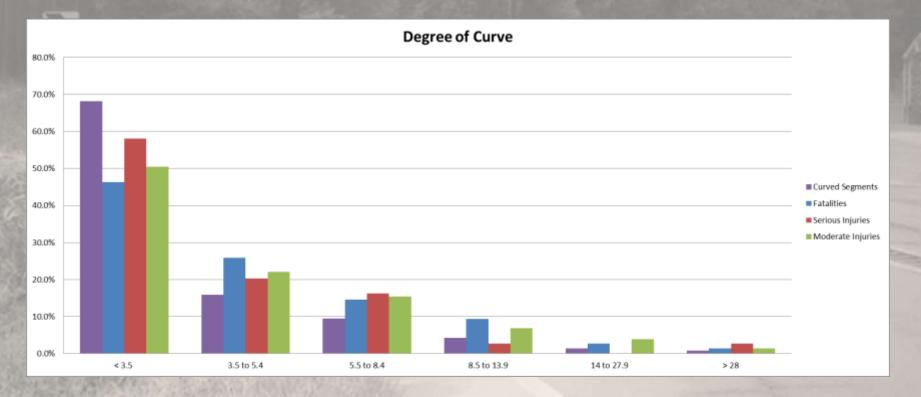














Location Identification

- 2-lane rural roadways (state-maintained)
- ADT Range 2500 7500
- Lane width = 12' or greater
- Shoulder width between 2' and 6'
 457 miles meet these criteria
 - Degree of curve > 3.5 (Radius < 1640')
 - 300 candidate curves
 - Still need to remove sites in H.009791, H.011233 and H.011234



Next Steps

- Action Step 2.3 Identify appropriate countermeasures, develop an implementation process and prioritize locations.
 - Near-term
 - Latest research will drive countermeasure selection
- Action Step 2.4 Implement appropriate countermeasures.
 - Mid-term
 - Consultant to develop site-specific plan sheets for FFY 14-15 letting (hopeful)
- Action Step 2.5 Track and evaluate safety performance.
 - Long-term
 - 3 years of after data needed



Action Step 2.5

Development of Evaluation Tool, LaSET



Questions?

April Renard, P.E. Highway Safety Engineer april.renard@la.gov

